

The Scotlandville, Denham Springs, and Baton Rouge Faults—

A Map Guide for Real Estate Buyers, Sellers, and Developers in the Greater Baton Rouge Area

Public Information Series No. 13 Summer 2008



Louisiana Geological Survey 3079 Energy, Coast & Environment Building Baton Rouge, Louisiana 70803 Tel: 225 578 5320 Fax: 225 578 3662 www.lgs.lsu.edu State of Louisiana Bobby J. Jindal, Governor

Louisiana State University, Baton Rouge William Jenkins, Chancellor

Louisiana Geological Survey Chacko J. John, Director and State Geologist

Disclaimer: The data and interpretations presented herein as annotated quarter-quadrangles are provided solely for the purpose of making specific information publicly available, and their provision does not imply recommendation or endorsement by the city-parish, state, or U.S. government, or Louisiana State University or the Louisiana Geological Survey; nor do any views and conclusions contained herein, which are those of the author/compiler, necessarily represent the official policies, either expressed or implied, of any government or its agents. Although these contents reflect careful compilation and interpretation of the best data sources available at the time of their preparation, no warranty expressed or implied is made regarding the accuracy or utility of the data and interpretations for any specific purpose, nor shall the act of distribution constitute any such warranty. The contents are made available with the understanding that they are not guaranteed to be complete or correct in every particular, and that conclusions drawn from them are the sole responsibility of the user. This disclaimer applies both to individual use of the data and aggregate use with other data. These contents are not legal documents and are not to be construed or used as such, and neither the Louisiana Geological Survey nor Louisiana State University shall be held responsible or liable for any use or misuse of them.

These annotated quarter-quadrangles are intended for use at the scale of their presentation herein, and any application of this information at larger scales in small areas and at individual locations may not accord with more detailed information generated from site-specific surveys in such locations.

Front cover: Damage to structures built on and near faults of the Baton Rouge system in East Baton Rouge Parish, selected from photographs on file at the Louisiana Geological Survey taken during field work for the investigation by H. L. Roland, T. F. Hill, P. Autin, C. O. Durham, and C. G. Smith, *The Baton Rouge and Denham Springs–Scotlandville faults: mapping and damage assessment*, prepared for the Louisiana Department of Natural Resources by the Louisiana Geological Survey and Durham Geological Associates Consultants (1981). Photos by P. Autin and F. K. Kring.

This public information document is part of a series published periodically by the Louisiana Geological Survey, whose offices are located at Louisiana State University, Room 3079 Energy, Coast & Environment Building, Baton Rouge, LA 70803-4101. This information is distributed free of charge. The publisher does not guarantee the accuracy or correctness of any information. Contact the LGS business office at (225) 578-5320 for extra copies or for more information, or visit the web site at http://www.lgs.lsu.edu.

This public document was published at a total cost of \$1622.32. One hundred copies of this document were published in this printing at a cost of \$1622.32. This document was published by the Louisiana Geological Survey, 3079 Energy, Coast and Environment, Louisiana State University, Baton Rouge, Louisiana, 70803, to aid in public understanding of the geology of Louisiana under the authority of R.S. 30:206. This material was printed in accordance with standards for printing by state agencies established pursuant to R.S. 43:31.

The Scotlandville, Denham Springs, and Baton Rouge Faults— A Map Guide for Real Estate Buyers, Sellers, and Developers in the Greater Baton Rouge Area

by: Richard P. McCulloh Faults of the Baton Rouge system have been shown to cause damage to road, pavement, and building structures gradually, over periods of decades, even though the case can be made that the rate of movement along them has increased in connection with human activities such as drainage alteration and groundwater withdrawal.

The format of this document is designed to resemble that of a map book used by realtors, but only in a very general way. The actual map pages of the reference document used by realtors in the Baton Rouge area, which are copyrighted, are not used here; rather, quarters of 7.5-minute topographic quadrangle sheets, corresponding to the same areas as those in which LIDAR (LIght Detection And Ranging) digital elevation models (DEMs) available from the Atlas Web site (http://atlas.lsu.edu/lidar/) are formatted, are used as base maps. These map excerpts are combined with images of the relevant LIDAR DEMs, on which interpreted surface fault traces are drawn. The area covered is a block of six quadrangles encompassing greater Baton Rouge. Within this area, only those quarter-quadrangles traversed by known surface faults are included.

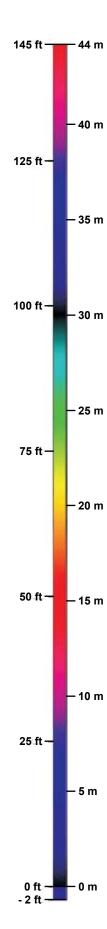
This format is also analogous to that used in the first detailed rendering of surface faults throughout East Baton Rouge Parish (Roland et al., 1981), in which interpreted fault traces were depicted on lot and block maps at a scale of 1 inch = 400 ft (1:4,800), permitting users to view the traces in relation to individual lots. A participant in this mapping was Durham Geological Associates Consultants, comprising the two co-compilers C. O. Durham, Jr. and C. G. Smith. Durham, who in the 1960s had been both the Chairman of the Louisiana State University Department of Geology and the Director of Research of the Louisiana Geological Survey, first revealed the Baton Rouge fault to the geological community and the Baton Rouge citizenry based on work he and his students had conducted. [Fisk (1944) had earlier sketched the fault trace on an aerial photograph of the area directly east of where it crosses the present Amite River flood plain, but his interpretations of the fault's origin and characteristics were entirely different, i.e., from the current perspective he failed to recognize the type of structure it is and instead included it with another type that he was investigating.]

An extended abstract by Durham and Peeples (1956) contained the first appearances in published literature of distinguishing characteristics, recognition criteria, and probable origin of the Baton Rouge fault essentially as would be agreed upon today. Although this abstract never was followed by a more in-depth treatment by its authors, it marks the debut of the Baton Rouge fault as we presently perceive it, and has influenced in some way virtually all subsequent works relating to this and other faults of the Baton Rouge fault system.

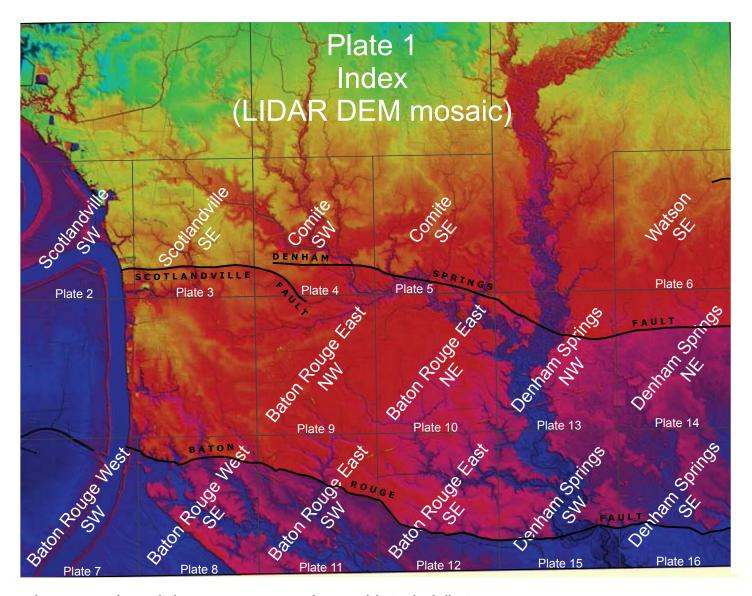
Although the traces of the Baton Rouge and Denham Springs-Scotlandville faults have been known with essential accuracy for some decades (cf. Roland et al., 1981; Durham, 1982; McCulloh, 1991), the advent of LIDAR-based imagery has made possible the rendering of their traces with hitherto unmatched precision. This has eliminated some ambiguities in previous interpretations based on topography represented by elevation contours at a 5-ft (1.5-m) interval and on structural damage patterns. For example, since their discovery the Scotlandville and Denham Springs faults have been interpreted alternately as distinct fault traces separated by a gap, and as differently named segments of one continuous fault trace. The LIDAR images make clear that the former interpretation is correct, and that the two form discrete, discontinous, and en echelon traces within the Denham Springs-Scotlandville fault zone.

Faults of the Baton Rouge system in East Baton Rouge Parish are active but have not been demonstrated to be seismic, i.e., to generate detectable earthquakes. Rather, they have been shown to cause damage to road, pavement, and building structures gradually, over periods of decades, even though the case can be made that the rate of movement along them has increased in connection with human activities such as drainage alteration and groundwater withdrawal.

A map rendering of engineering-geologic hazards for East Baton Rouge Parish (Autin and McCulloh, 1991) depicts a 200-ft (approximately 60-m) zone on either side of the interpreted fault trace as potentially susceptible to damages to developments, though this was and remains little more than a guess. Given the unknowns and the faults' proven capacity to generate expensive damages to structures along their traces in places, public awareness of them needs to be comparable to that for flood zones: we are well advised to remain mindful of proximity to them and to consider their potential to cause damage, and to understand that discounting or ignoring such potential may entail unacceptable risks. It is hoped that this document will make the basis for such awareness more accessible to the public.



Elevation scale for views of LIDAR (LIght Detection And Ranging) digital elevation models (DEMs) depicted in *Plates* 1–16.



Index consisting of mosaicked LIDAR DEMs covering the areas of the Scotlandville, Comite, Watson, Baton Rouge West, Baton Rouge East, and Denham Springs 7.5-minute quadrangles. LIDAR DEMs in quarter-quadrangle format mosaicked in this plate, and those presented separately along with corresponding excerpts of topographic quadrangle sheets (available as "digital raster graphics," or DRGs) in following plates, are from the Atlas Web site (http://atlas.lsu.edu/lidar/).

> Plates 2-16: Quarter-quadrangles traversed by known active surface faults, with interpreted fault traces drawn: (a) views of LIDAR DEMs of quarter-quadrangles, and (b) views of LIDAR DEMs of quarter-quadrangles combined with excerpted quarters of 7.5-minute topographicquadrangle DRGs.

Solid lines = fault traces

Dashed lines = inferred fault traces

U = upthrown block

D = downthrown block

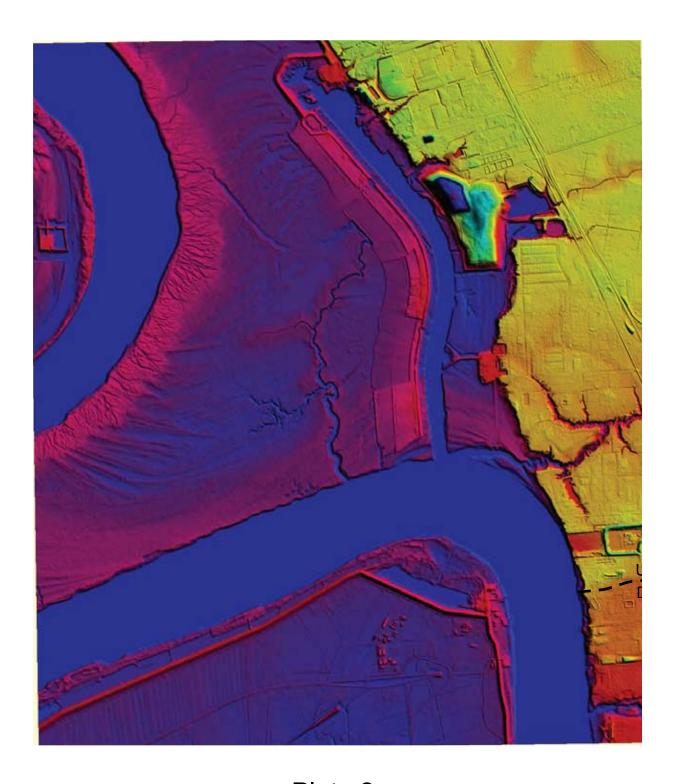


Plate 2a Scotlandville SW (LIDAR DEM)

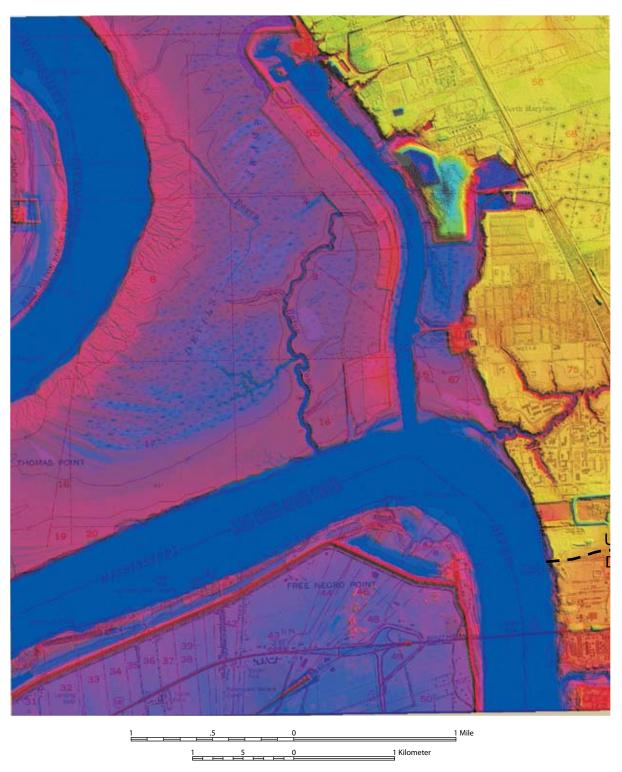


Plate 2b Scotlandville SW (LIDAR DEM + DRG)

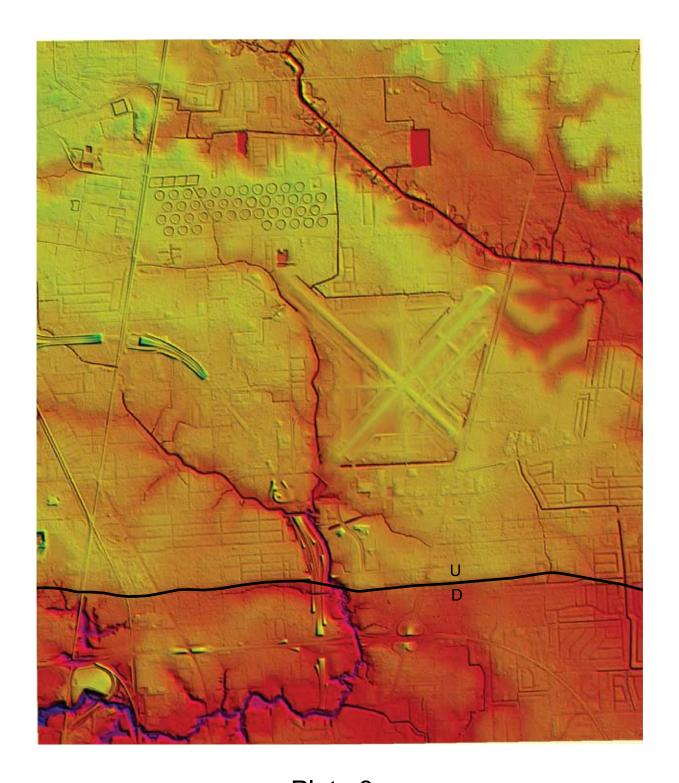
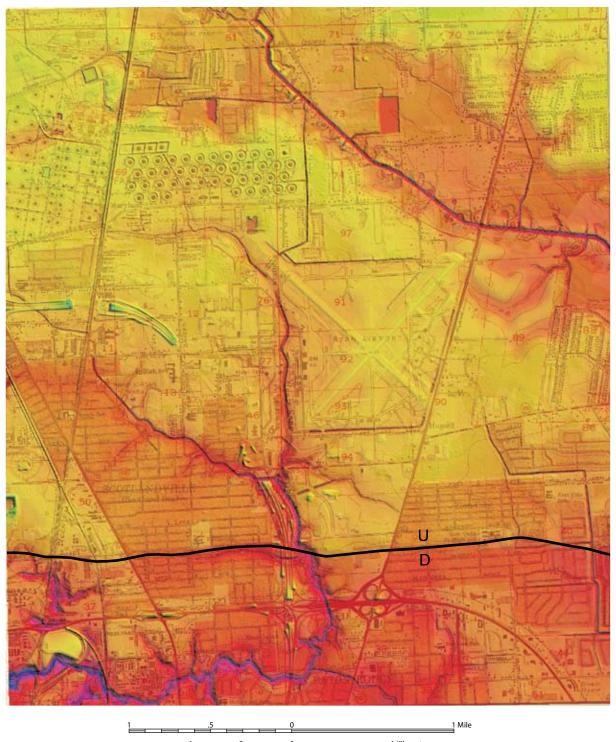


Plate 3a Scotlandville SE (LIDAR DEM)



1 Kilometer

Plate 3b Scotlandville SE (LIDAR DEM + DRG)

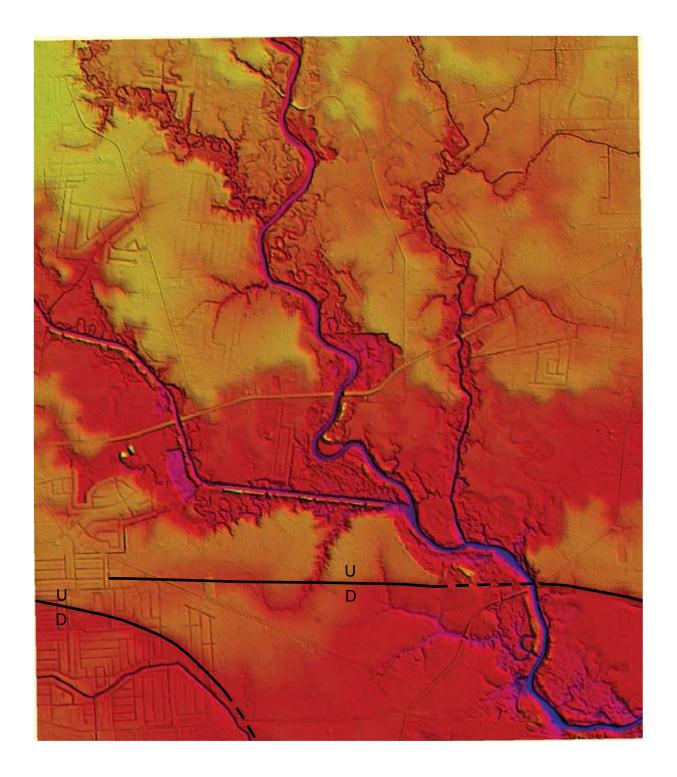


Plate 4a Comite SW (LIDAR DEM)

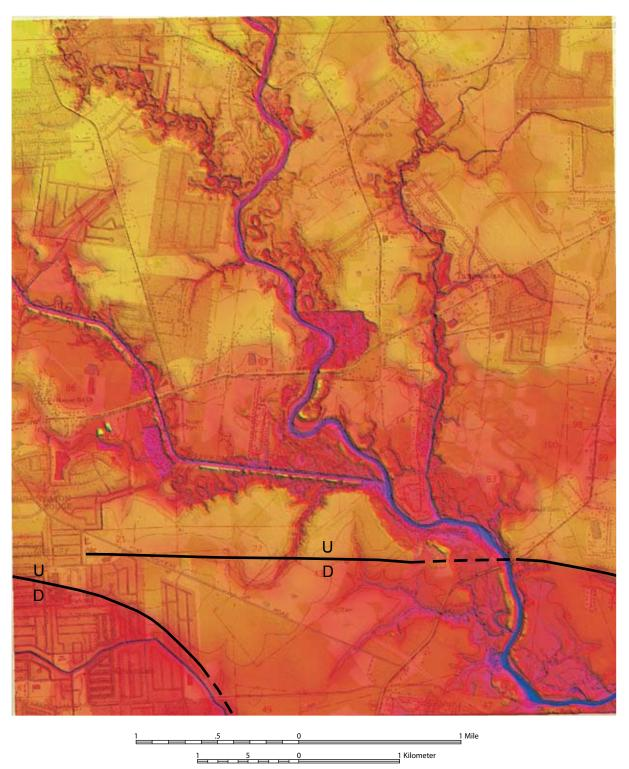


Plate 4b Comite SW (LIDAR DEM + DRG)

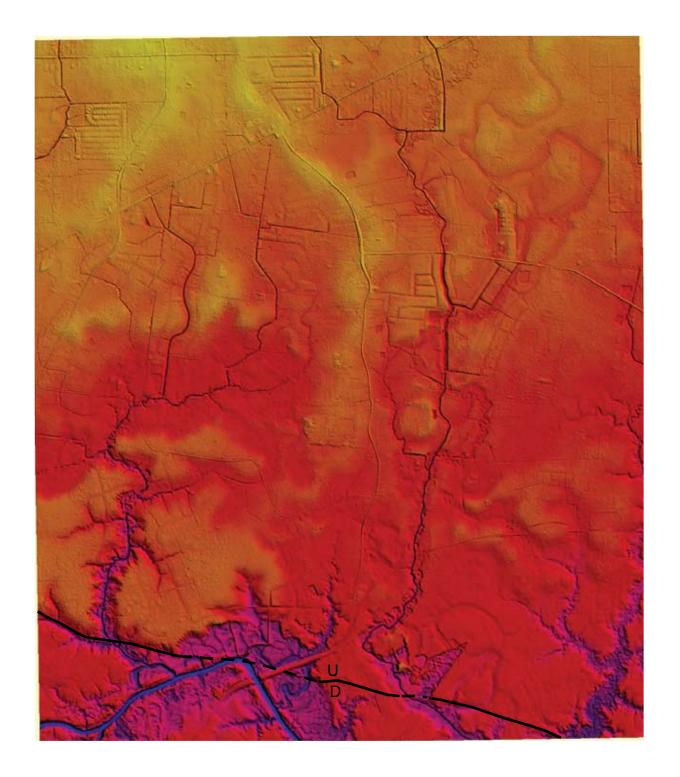


Plate 5a Comite SE (LIDAR DEM)

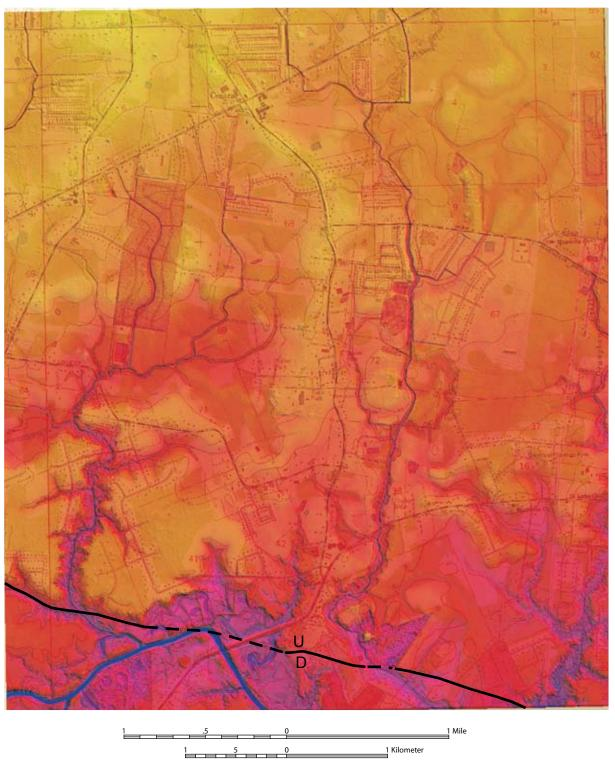


Plate 5b Comite SE (LIDAR DEM + DRG)

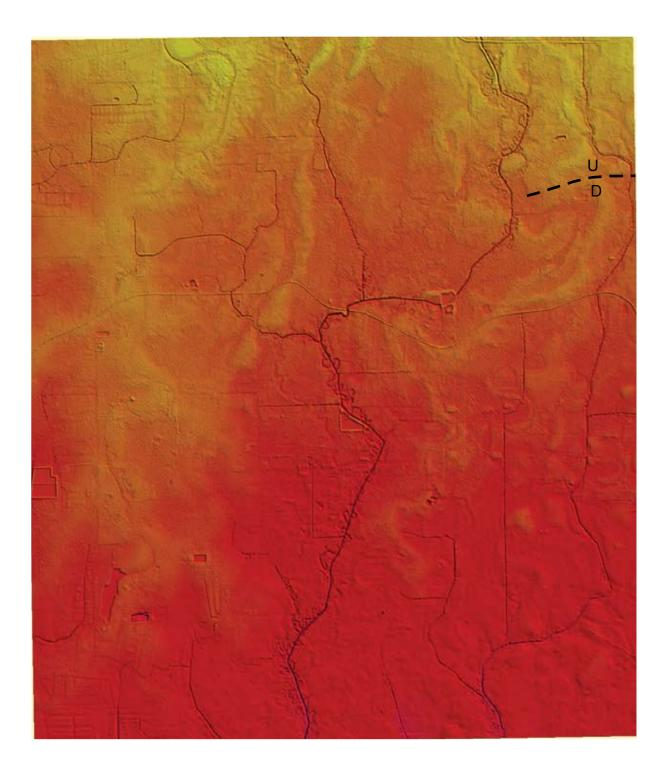


Plate 6a Watson SE (LIDAR DEM)

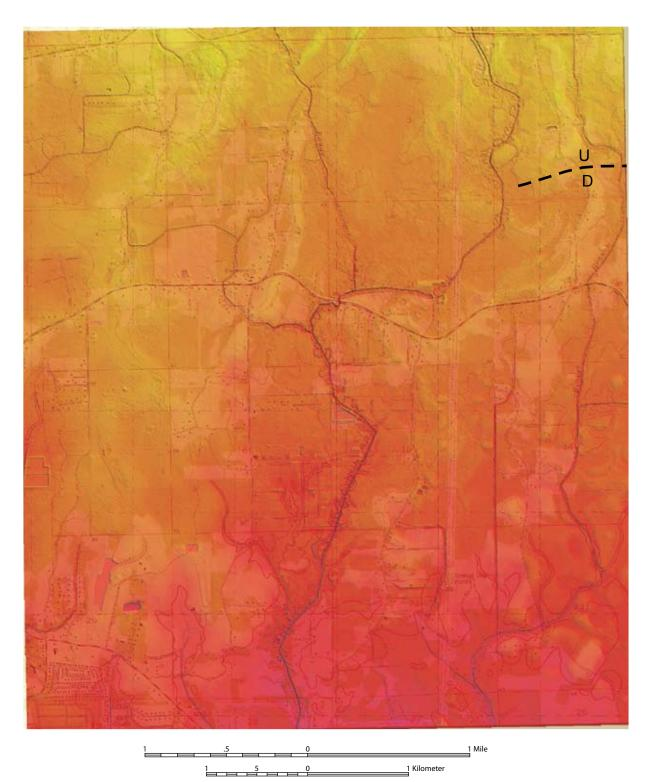


Plate 6b Watson SE (LIDAR DEM + DRG)





Plate 7a Baton Rouge West SW (LIDAR DEM)



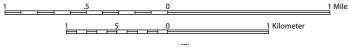


Plate 7b Baton Rouge West SW (LIDAR DEM + DRG)

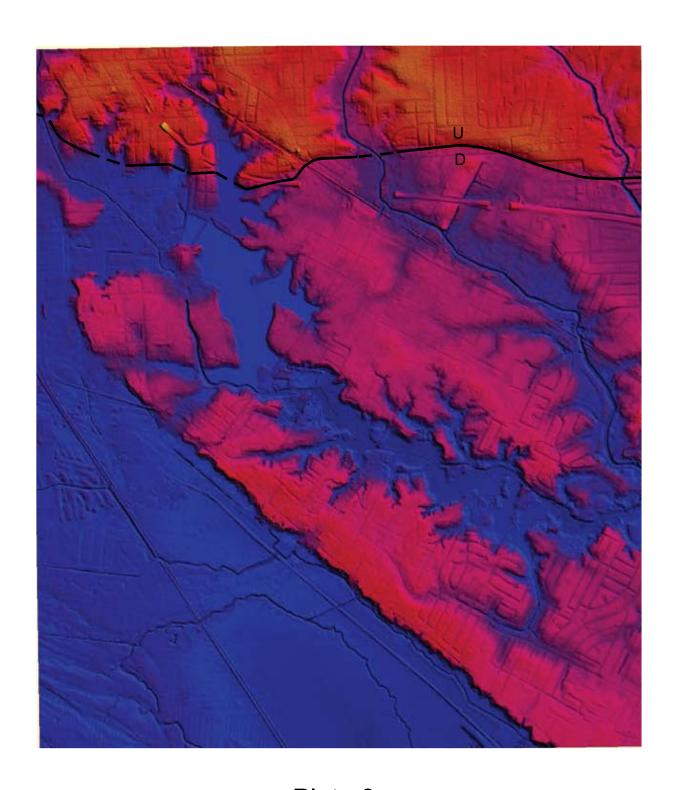


Plate 8a Baton Rouge West SE (LIDAR DEM)

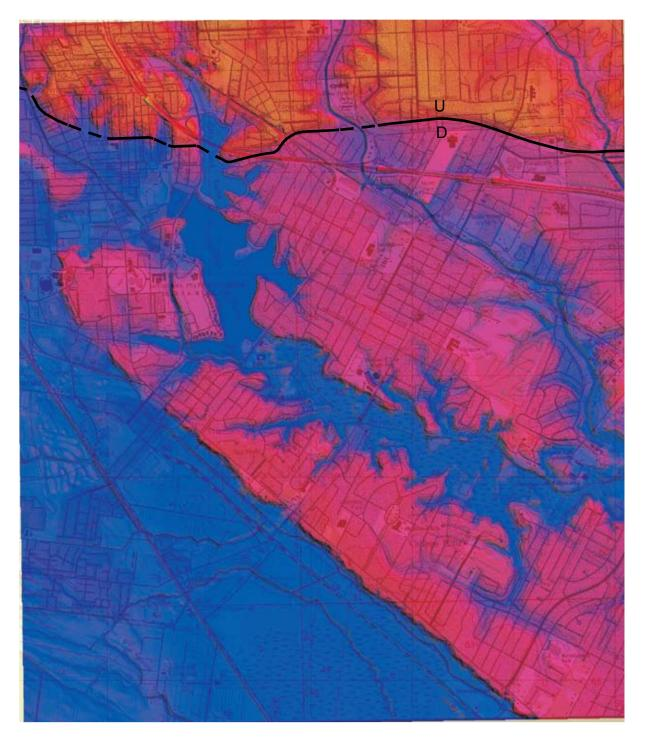




Plate 8b Baton Rouge West SE (LIDAR DEM + DRG)

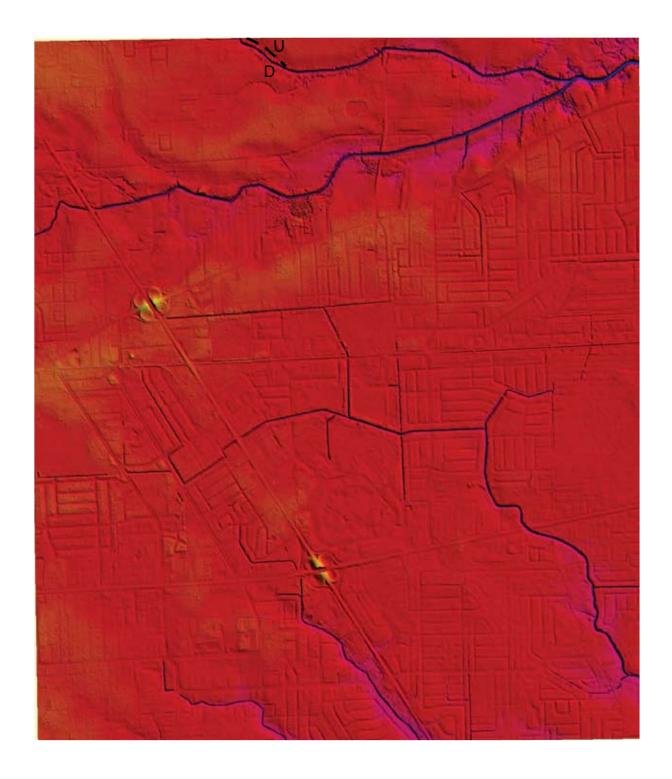
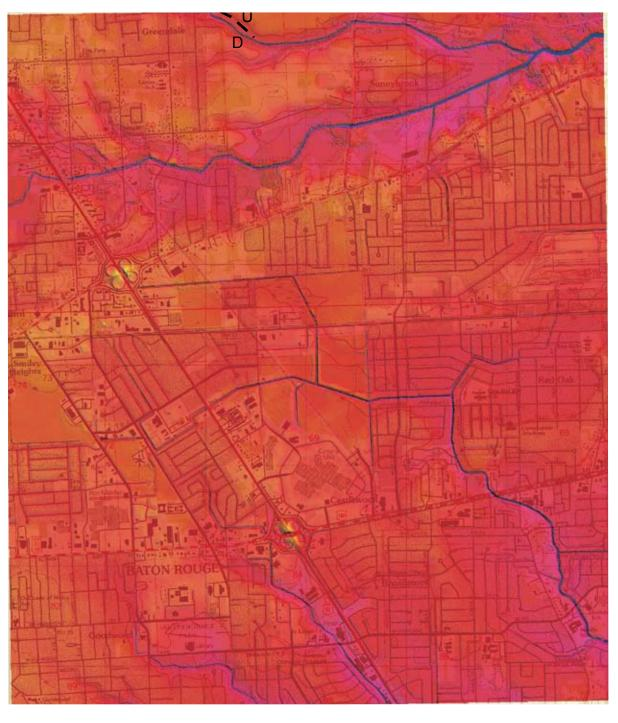


Plate 9a Baton Rouge East NW (LIDAR DEM)



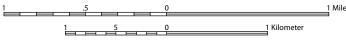


Plate 9b Baton Rouge East NW (LIDAR DEM + DRG)

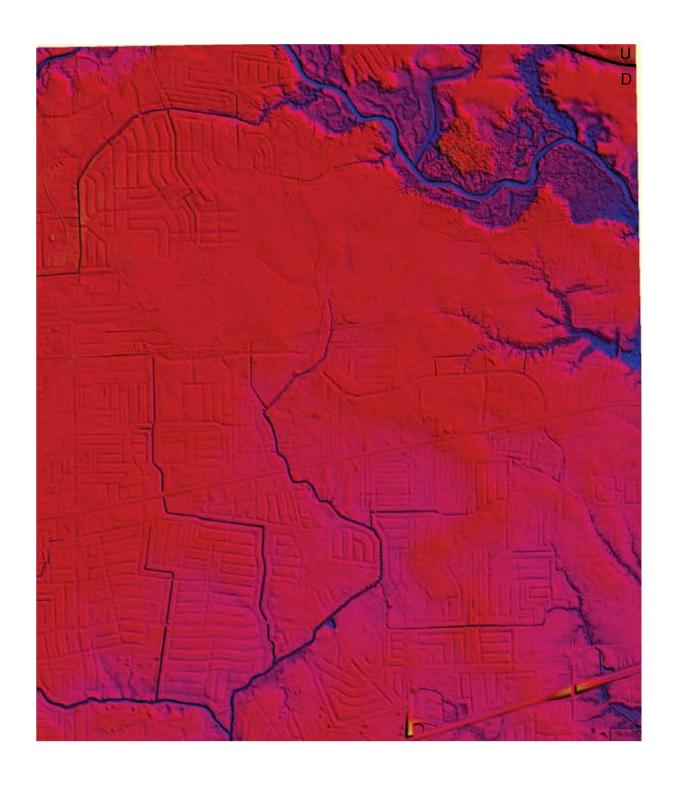
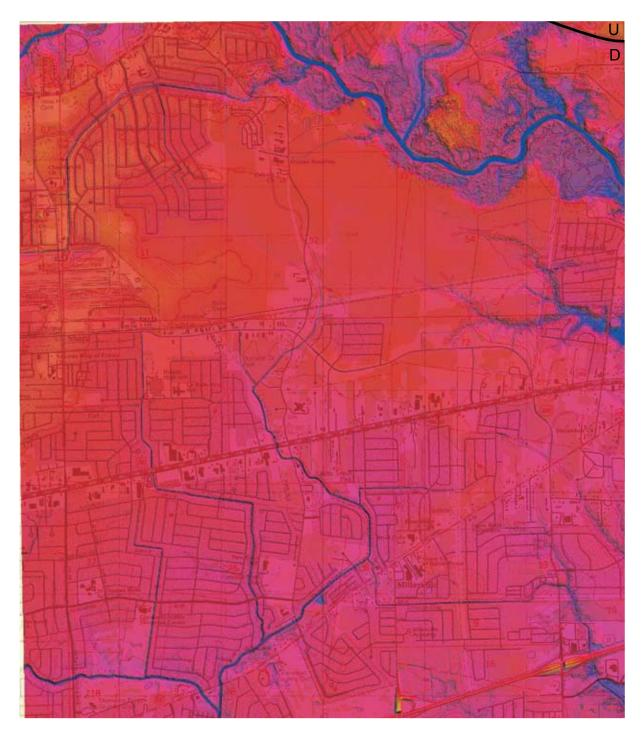
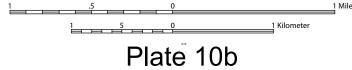


Plate 10a Baton Rouge East NE (LIDAR DEM)





Baton Rouge East NE (LIDAR DEM + DRG)




Plate 11a Baton Rouge East SW (LIDAR DEM)

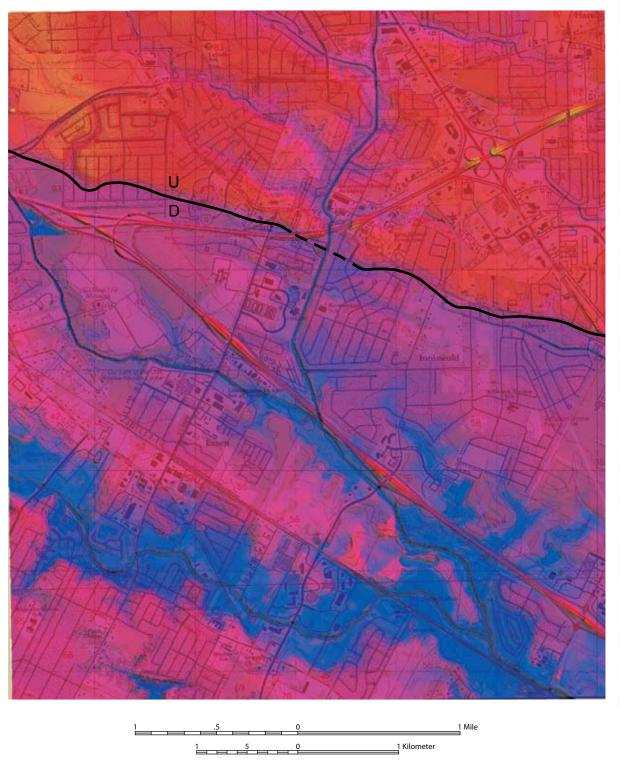


Plate 11b Baton Rouge East SW (LIDAR DEM + DRG)

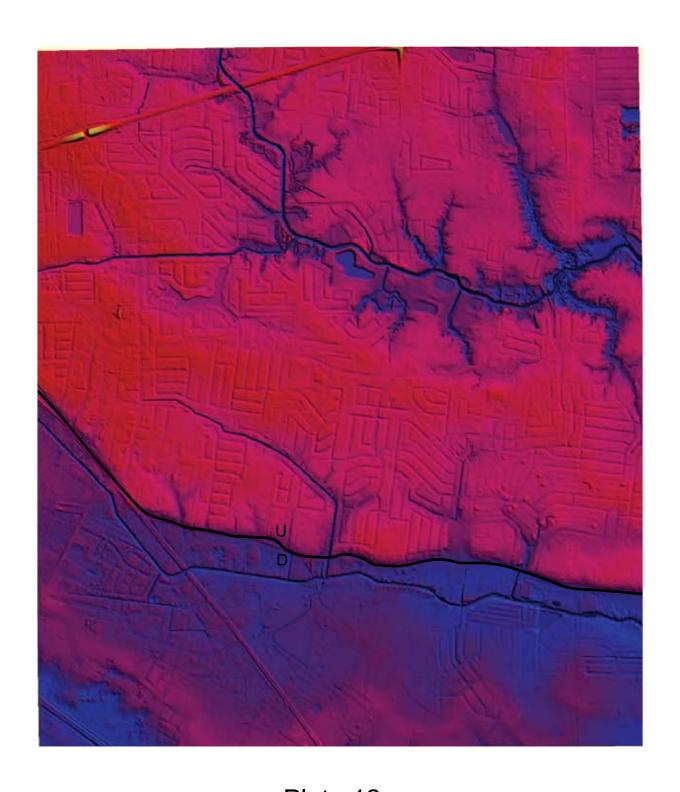


Plate 12a Baton Rouge East SE (LIDAR DEM)

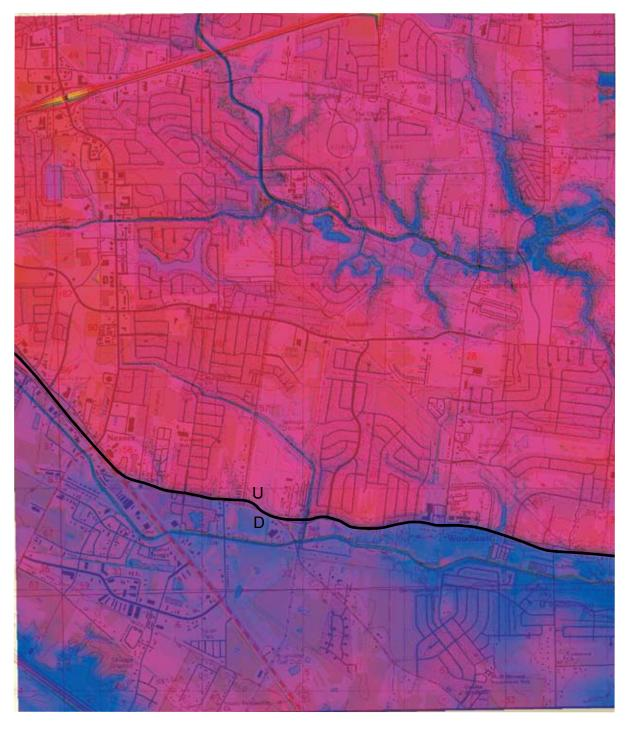




Plate 12b Baton Rouge East SE (LIDAR DEM + DRG)



Plate 13a Denham Springs NW (LIDAR DEM)

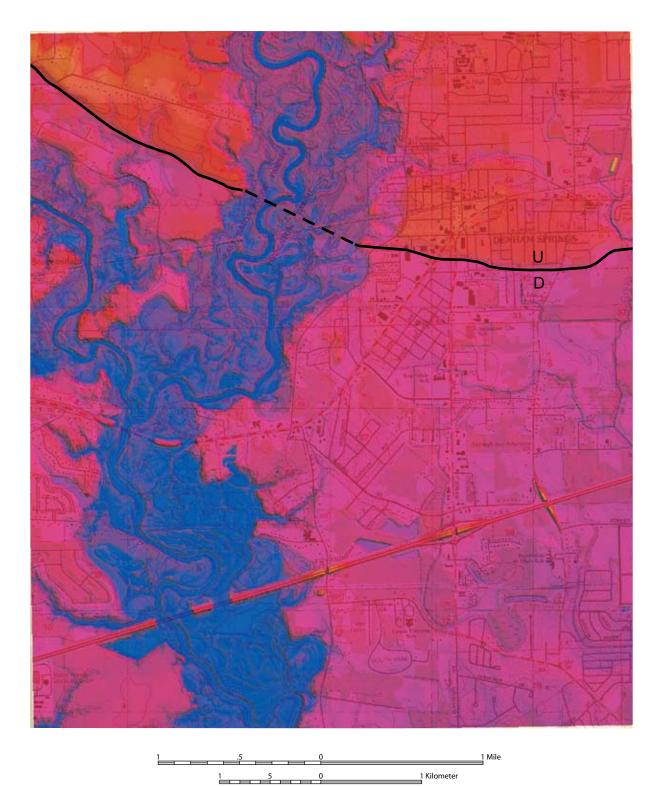


Plate 13b Denham Springs NW (LIDAR DEM + DRG)

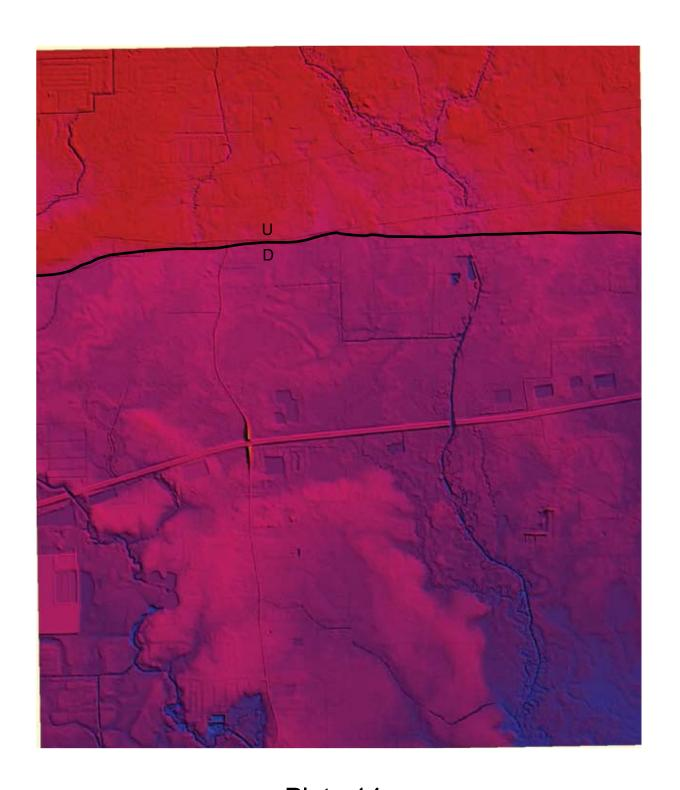


Plate 14a Denham Springs NE (LIDAR DEM)

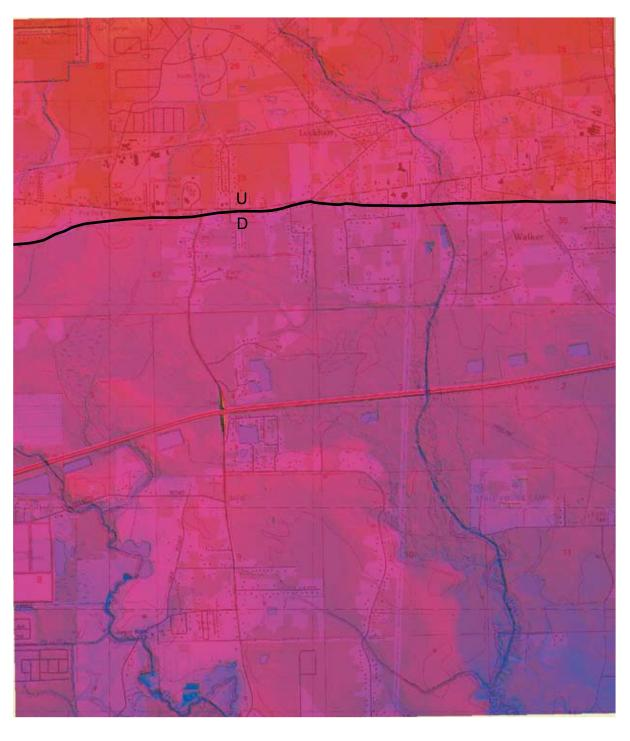




Plate 14b Denham Springs NE (LIDAR DEM + DRG)


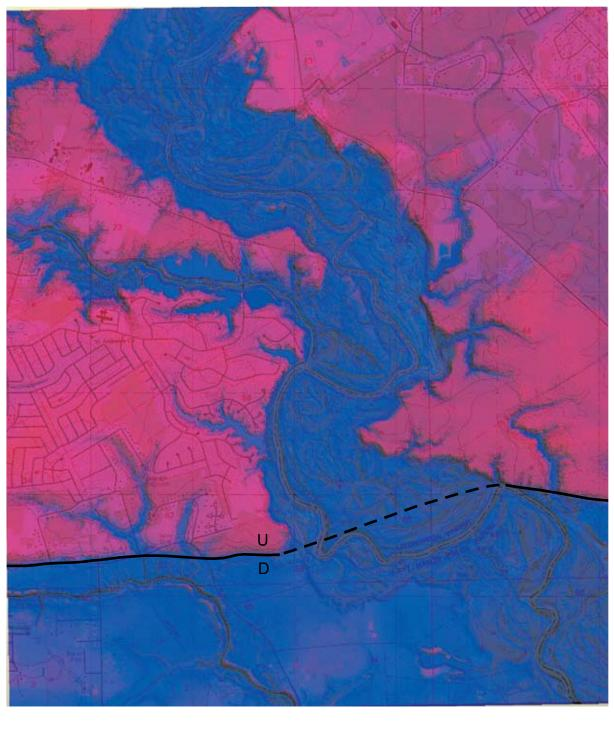


Plate 15a Denham Springs SW (LIDAR DEM)



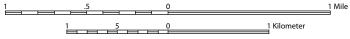


Plate 15b Denham Springs SW (LIDAR DEM + DRG)

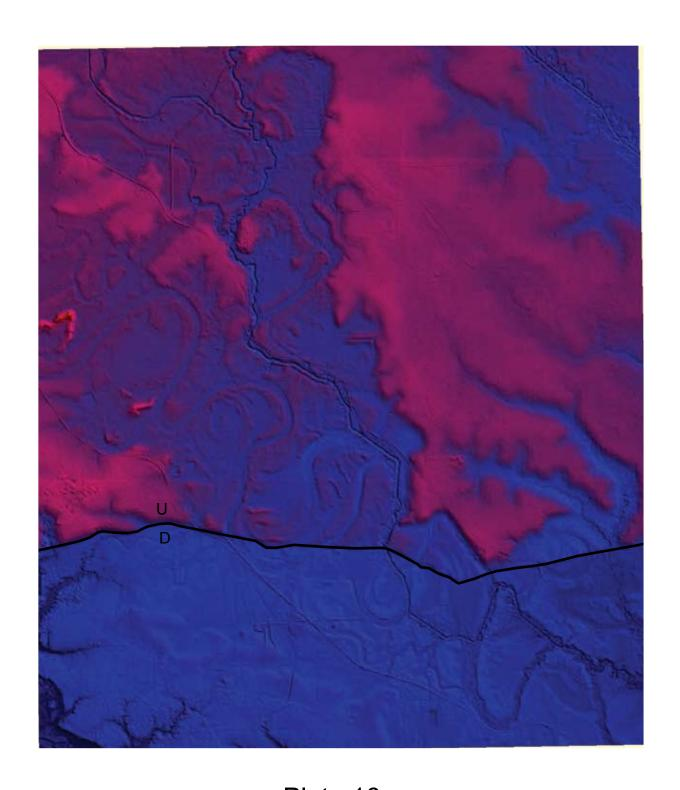


Plate 16a Denham Springs SE (LIDAR DEM)

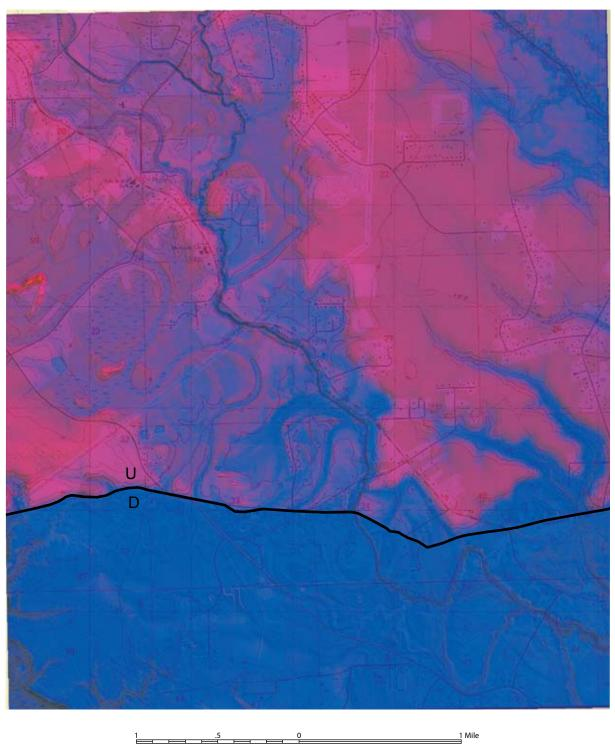


Plate 16b Denham Springs SE (LIDAR DEM + DRG)

References and Information Sources

- Autin, W. J., and R. P. McCulloh, 1991, Geologic and derivative engineering geology hazard maps of East Baton Rouge Parish, Louisiana: Louisiana Geological Survey Open-File Series No. 91–01, prepared for East Baton Rouge Parish Department of Public Works under project no. 90-MS-CP-0024, 31 plates plus index and explanation. [This document is out of print, but is available in a slightly different format from the city-parish Department of Public Works, Engineering Division.]
- Durham, C. O. Jr. (compiler), 1982, [Baton Rouge and Denham Springs–Scotlandville fault zones, Florida parishes, Louisiana]: unpublished map, Louisiana Geological Survey, Baton Rouge, scale 1:250,000.
- Durham, C. O. Jr., and E. M. Peeples III, 1956,
 Pleistocene fault zone in southeastern Louisiana [Abstract]: Gulf Coast Association of Geological Societies Transactions, v. 6, p. 65–66.
- Fisk, H. N., 1944, Geological investigation of the alluvial valley of the lower Mississippi River: Vicksburg, Mississippi, U.S. Army Corps of Engineers, 78 p. plus plates.
- Hanor, J. S., 1982, Reactivation of fault movement, Tepetate fault zone, south central Louisiana: Gulf Coast Association of Geological Societies Transactions, v. 32, p. 237–245.
- Heinrich, P. V., 2000, De Quincy fault-line scarp, Beauregard and Calcasieu parishes, Louisiana: Basin Research Institute Bulletin, v. 9, p. 38–50.
- Heinrich, P. V., 1997, Pleistocene fault-line scarps and neotectonics in southwest Louisiana: Geological Society of America Abstracts with Programs, v. 29, no. 3, p. 23.
- Heinrich, P. V., and R. P. McCulloh (compilers), 2007, New Roads, LA 30 x 60 minute geologic quadrangle: Open-File Map 2007–04, Louisiana Geological Survey, Baton Rouge, scale 1:100,000.
- Heinrich, P. V., and R. P. McCulloh (compilers), 2000, Baton Rouge West, LA 7.5 minute geologic quadrangle: Open-File Map 2000–02, Louisiana Geological Survey, Baton Rouge, scale 1:24,000.
- Heinrich, P. V., and Autin, W. J. (compilers), 2000, Baton Rouge 30 x 60 Minute Geologic Quadrangle: Louisiana Geological Survey, Baton Rouge, Scale 1:100,000.
- McCulloh, R. P., 2001, Active faults in East Baton Rouge Parish, Louisiana: Louisiana Geological Survey, Public information series no. 8, 6 p.
- McCulloh, R. P., 1996, Topographic criteria bearing on the interpreted placement of the traces of faults of the Baton Rouge system in relation to their fault-line scarps: Louisiana Geological Survey, Open-File Series No. 96–01, 13 p.
- McCulloh, R. P., 1991, Surface faults in East Baton Rouge Parish: Louisiana Geological Survey, Open-File Series No. 91–02, 25 p. plus plate (five sheets).

- McCulloh, R. P., and P. V. Heinrich (compilers), 2001a, Comite, LA 7.5 minute geologic quadrangle: Open-File Map 2001–01, Louisiana Geological Survey, Baton Rouge, scale 1:24,000.
- McCulloh, R. P., and P. V. Heinrich (compilers), 2001b, Denham Springs, LA 7.5 minute geologic quadrangle: Open-File Map 2001–02, Louisiana Geological Survey, Baton Rouge, scale 1:24,000.
- McCulloh, R. P., and P. V. Heinrich (compilers), 2000a, Baton Rouge East, LA 7.5 minute geologic quadrangle: Open-File Map 2000–03, Louisiana Geological Survey, Baton Rouge, scale 1:24,000.
- McCulloh, R. P., and P. V. Heinrich (compilers), 2000b, Scotlandville, LA 7.5 minute geologic quadrangle: Open-File Map 2000–01, Louisiana Geological Survey, Baton Rouge, scale 1:24,000.
- Roland, H. L., T. F. Hill, P. Autin, C. O. Durham, and C. G. Smith, 1981, The Baton Rouge and Denham Springs–Scotlandville faults: mapping and damage assessment: report prepared for Louisiana Department of Natural Resources by Louisiana Geological Survey and Durham Geological Associates Consultants under contract no. 21576-80-01, 26 p. plus plates (16 oversized map sheets, scale 1 inch = 400 ft).
- Snead, J. I., and R. P. McCulloh (compilers), 1984, Geologic map of Louisiana 1984: Louisiana Department of Natural Resources, Louisiana Geological Survey, scale 1:500,000.

